# Bush Heritage Australia: Tackling the threat of feral cats



Vanessa Westcott May 2018









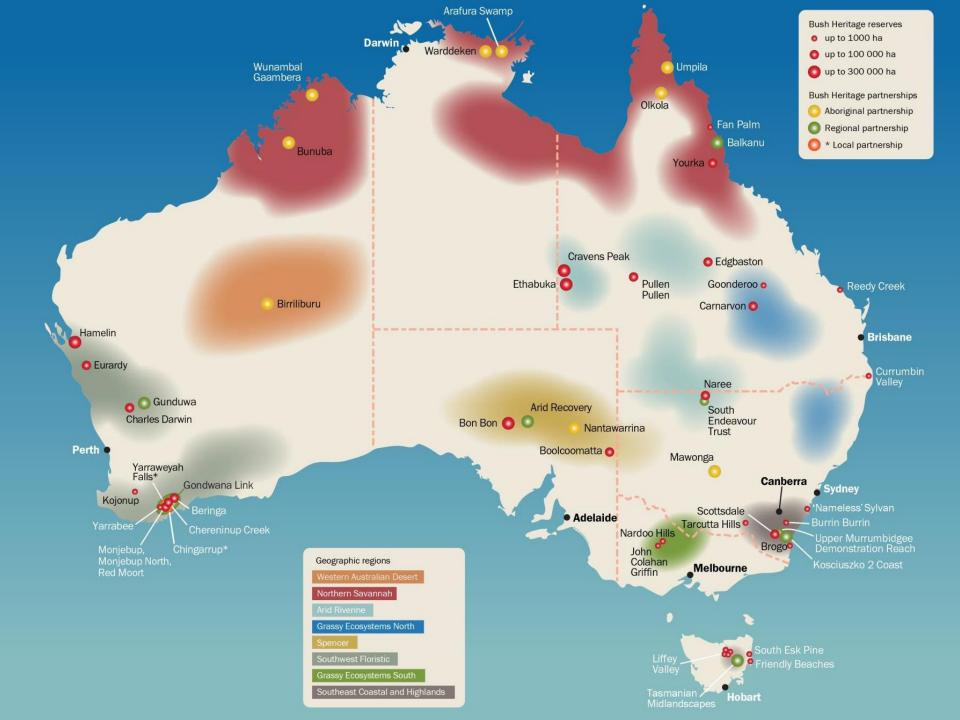












## National efforts

#### 13 research projects:

- GPS collars
- Habitat partitioning
- Stomach contents
- Lure trials

#### 55 monitoring programs:

- Sand pads
- Motion sensor cameras (23)
- Spotlighting
- Cat detector dogs

#### 26 control programs:

- Shooting
- Felixer (grooming traps)
- Trapping
- Baiting



Felixer (grooming trap) trials, Qld



Cat detection dog, Qld



Sand pad monitoring, WA





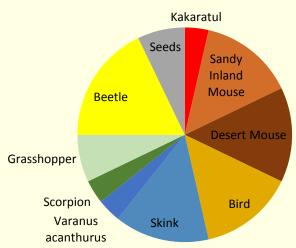
Mungarlu Ngurrarankatja Rirraunkaja

(Aboriginal Corporation) RNTBC









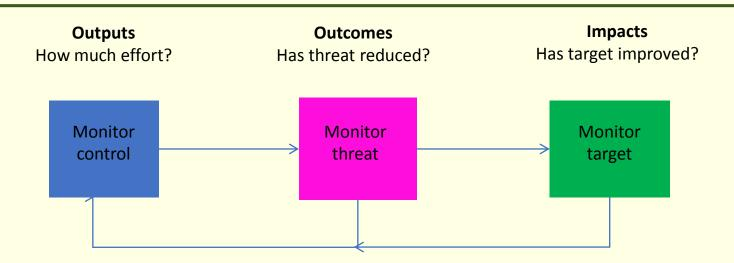


## Bush Heritage approach to feral cat programs

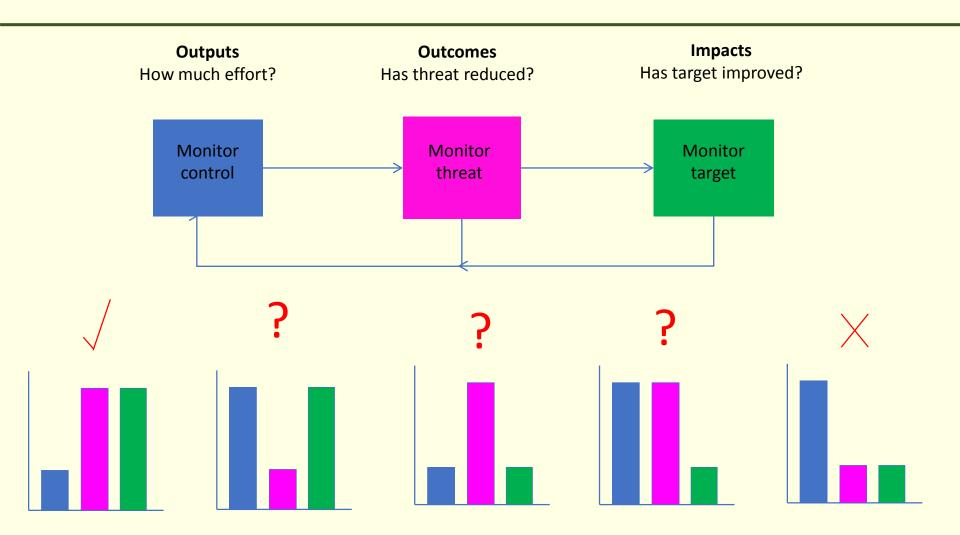
- Ethical
- Good science
- Targeted space + time
- Landscape-scale solutions
- Protecting wild populations
- Building resilience + tolerance
- Benefits beyond our borders
- Long-term commitment
- Adaptive management



## Adaptive Management: Types of monitoring



## Adaptive Management: Types of monitoring



## Outputs: Eradicat baiting

- ECU, Tim Doherty PhD project
- Baited v unbaited
- Bait preparation: sweating, insecticide
- Baiting weather: dry conditions
- Bait deployment: tracks, 1 per 100 m
- Measure:
  - km of track baited
  - days of staff time



#### **Baiting**

Year	Season
2013	Spring
2014	Autumn
2015	Autumn
2016	Autumn
2017	Autumn
2018	Autumn





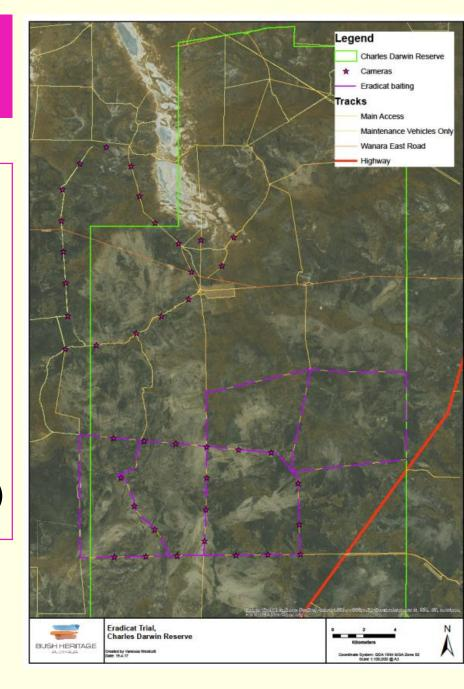
## Outcome: Cat activity

### • Monitoring:

- Cameras: 1 month pre- and postbaiting
- Lures: chicken wings
- Measure:
  - Cat (+fox) activity motion sensor cameras
- Analysis:
  - BACI (Before, After, Control, Impact)







# Feral cat activity = high



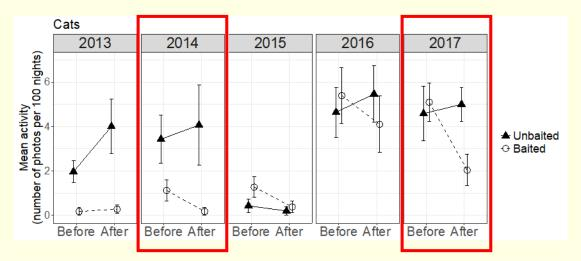




2 nights

# Feral cat activity = high





2016		2017			
Pre-baiting	Post-baiting	<b>Pre-baiting</b>	Post-baiting		
62.5%	60%	70%	65%		

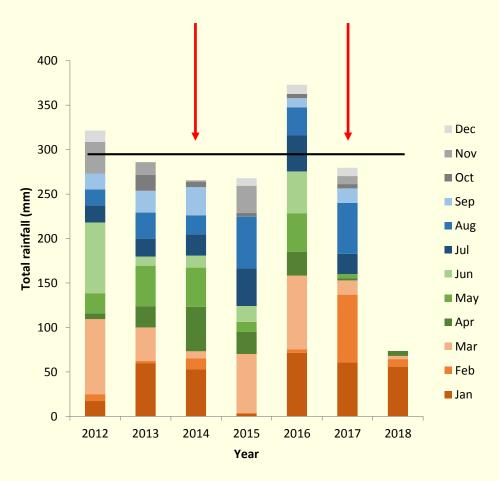


Activity of cats and dingoes before and after baiting in the baited (south) and unbaited (north) areas, Charles Darwin Reserve.

## Eradicat trial: other factors

### Further analysis:

- Weather
- Camera model + cumulative effects?
- Correlations with other species



Rainfall

## Impacts: Native fauna activity


- Monitoring in baited + unbaited areas:
  - Malleefowl mounds annual
  - Pitfall trapping annual
- Measures:
  - Malleefowl mound activity
  - Small mammal + reptile richness and activity
- Analysis:
  - Change through time, comparison between baited and unbaited




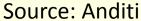
# Malleefowl monitoring

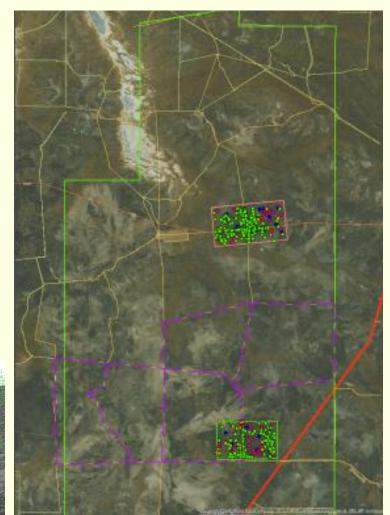
- LiDAR = Light Detection and Ranging, a remote sensing method that uses light (pulsed laser) to measure ranges (variable distances) to the Earth
- Found 80 new mounds to monitor each year



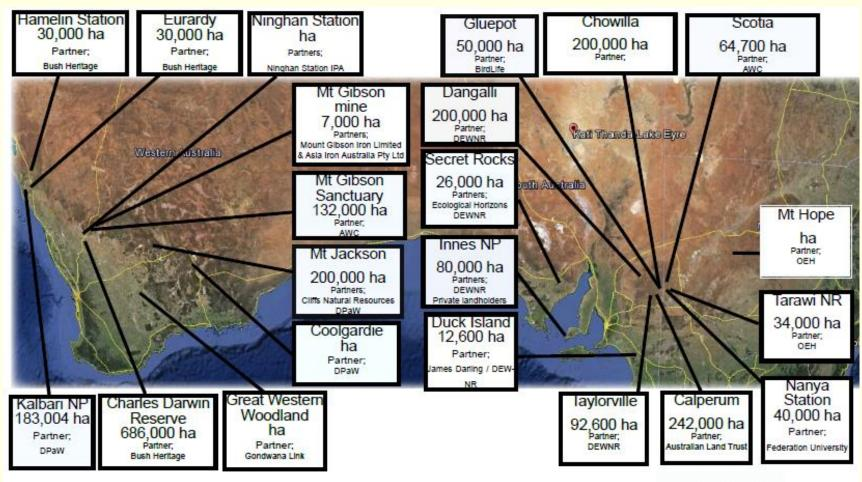








### National Adaptive Management Malleefowl Project











# Adaptive management

#### **OUTPUTS**

Baiting



Bait density?
Once a year only?
Non-target uptake?

#### **OUTCOMES**

Camera monitoring of cat activity



Cameras for 1 month before + after enough?

#### **IMPACTS**

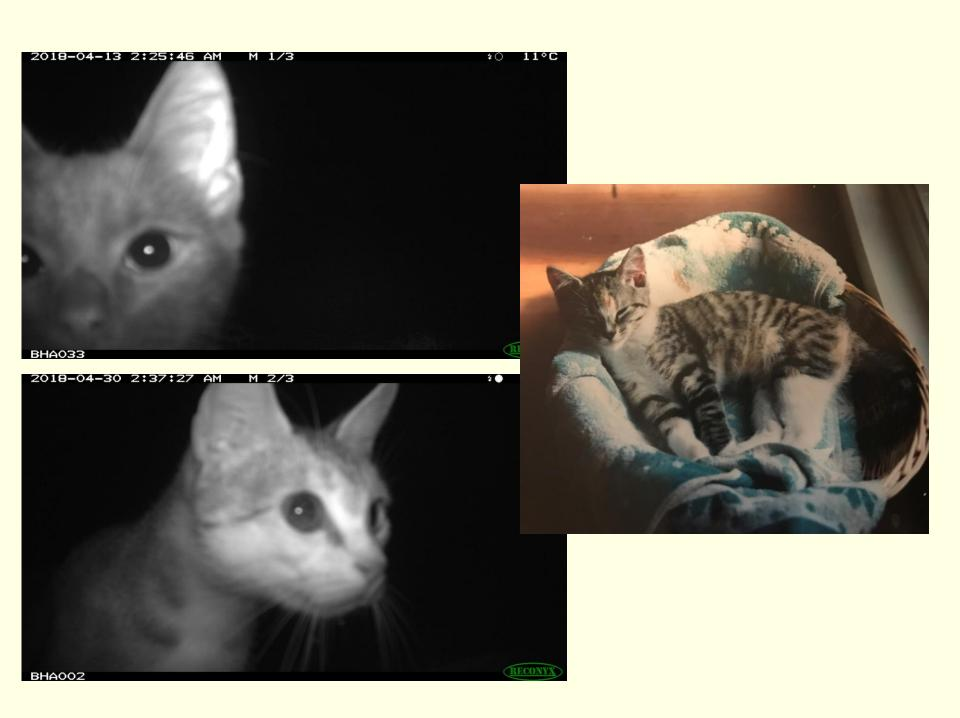
Monitoring of native fauna



Enough pitfall trap nights per season?














# Thank you



Eurardy Reserve

BUSH HERITAGE
AUSTRALIA

Photos taken by Ben Parkhurst





# Pitfall trapping

Treatment	No. of pitfall	Year of spring survey					
	sites	2012	2013	2014	2015	2016	2017
Baited	7	Х	Х		Х	Х	Х
Unbaited	7	Х	Х		Х	Х	Х



